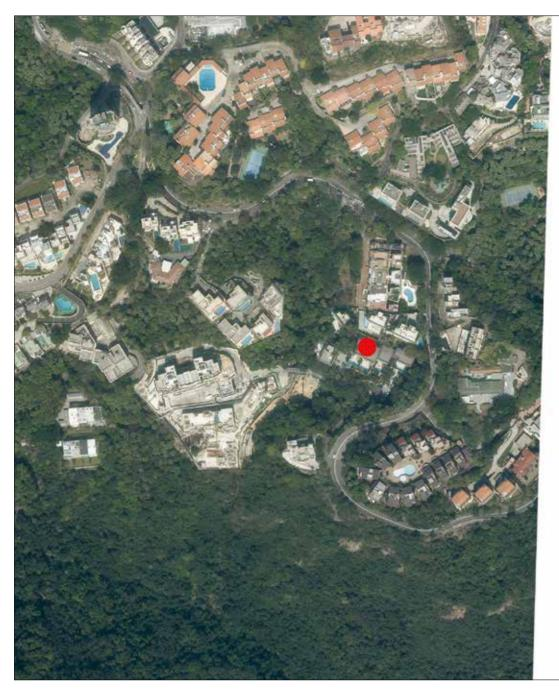
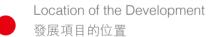
8

發展項目的鳥瞰照片





This blank area falls outside the coverage of the aerial photograph 鳥瞰照片並不覆蓋本空白範圍



Extract from the aerial photograph taken by the Survey and Mapping Office of the Lands Department at a flying height of 6,900 feet, photo No.E199469C, dated 6th March 2023.

摘錄自地政總署測繪處於2023年3月6日在6,900呎飛行高度拍攝之鳥瞰照片,編號為E199469C。

Notes:

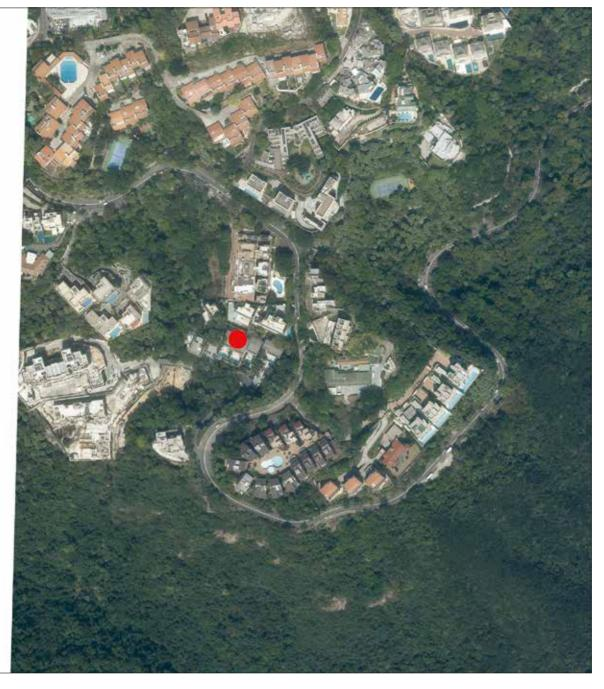
- 1. The Aerial Photograph is provided by the CSDI Portal and intellectual property rights are owned by the Government of the HKSAR.
- 2. Survey and Mapping Office, Lands Department, The Government of HKSAR © copyright reserved reproduction by permission only.
- 3. The Vendor advises prospective purchasers to conduct an on-site visit for a better understanding of the Development site, its surrounding environment and the public facilities nearby.
- 4. The aerial photograph may show more than the area required under the Residential Properties (First-hand Sales) Ordinance due to the technical reason that the boundary of the Development is irregular.

附註:

- 1. 鳥瞰照片由空間數據共享平台提供,香港特別行政區政府為知識產權擁有人。
- 2. 香港特別行政區地政總署測繪處◎版權所有,未經許可,不得複製。
- 3. 賣方建議買方到該發展地盤作實地考察,以獲取對該發展地盤以及周圍地區的公共設施及環境較佳的了解。
- 4. 由於發展項目的邊界不規則的技術原因,鳥瞰照片可能顯示多於《一手住宅物業銷售條例》所要求顯示的範圍。

AERIAL PHOTOGRAPH OF THE DEVELOPMENT

發展項目的鳥瞰照片



This blank area falls outside the coverage of the aerial photograph

鳥瞰照片 並不覆蓋 本空白範圍



Location of the Development 發展項目的位置

Extract from the aerial photograph taken by the Survey and Mapping Office of the Lands Department at a flying height of 6,900 feet, photo No.E199470C, dated 6th March 2023.

摘錄自地政總署測繪處於2023年3月6日在6,900呎飛行高度拍攝之鳥瞰照片,編號為E199470C。

Notes:

- 1. The Aerial Photograph is provided by the CSDI Portal and intellectual property rights are owned by the Government of the HKSAR.
- 2. Survey and Mapping Office, Lands Department, The Government of HKSAR © copyright reserved reproduction by permission only.
- 3. The Vendor advises prospective purchasers to conduct an on-site visit for a better understanding of the Development site, its surrounding environment and the public facilities nearby.
- 4. The aerial photograph may show more than the area required under the Residential Properties (First-hand Sales) Ordinance due to the technical reason that the boundary of the Development is irregular.

附註:

- 1. 鳥瞰照片由空間數據共享平台提供,香港特別行政區政府為知識產權擁有人。
- 香港特別行政區地政總署測繪處◎版權所有,未經許可,不得複製。
- 3. 賣方建議買方到該發展地盤作實地考察,以獲取對該發展地盤以及周圍地區的公共設施及環境較佳的了解。
- 4. 由於發展項目的邊界不規則的技術原因,鳥瞰照片可能顯示多於《一手住宅物業銷售條例》所要求顯示的範圍。